Intersection Vehicle Traffic Count Data



Major Road:Cedar Hill RdMinor Road:Cedarglen RdMunicipality:District of Saanich

File Name: 1012895 - Cedar Hill Rd and Cedarglen Rd.xlsx

Location #: TIN000532 **Count ID:** 2022010

Date: October 25, 2022

Day-of-week: Tuesday

Intersection Type: 4-leg
Signalized: Tuesday
Weather: Rain, 10°

Vehicle Classification: Car, Trucks, Pedestrian, Bikes

Time of Day	Start	End	Duration
AM	07:30	09:30	02:00
MD	ı	•	-
PM	14:00	18:00	04:00
Total	07:30	18:00	06:00

Notes

Comments

Tue Oct 25, 2022

Full Length (7:30 AM-9:30 AM, 2 PM-6 PM)

All Classes (Motorcycles, Lights, Single-Unit Trucks, Articulated Trucks, Buses, Pedestrians, Bicycles on Road,

Bicycles on Crosswalk)

All Movements

ID: 1012895, Location: 48.480335, -123.339749, Site Code:

TIN000532



McElhanney

Provided by: McElhanney Kamloops 710 Laval Crescent, Kamloops, BC, V2C5P3, CA

Leg Direction	Cedar I Southb						Cedargl Westbo						Cedar I Northbo						Cedargle Eastbou					
Time	R	Т	L	U	Арр	Ped*	R	Т	L	U	Арр	Ped*	R	Т	L	U	Арр	Ped*	R	Т	L	J A	p Ped*	Int
2022-10-25 7:30AM	1	89	3	0	93	0	0	1	1	0	2	0	0	21	4	0	25	0	11	2	1		4 0	_
7:45AM	1	89	6	0	96	0	3	1	2	0	6	0	3	30	2	0	35	1	6	3	2	0 1	1 0	148
Hourly Total	2	178	9	0	189	0	3	2	3	0	8	0	3	51	6	0	60	1	17	5	3	0 2	25 0	282
8:00AM	0	105	4	0	109	1	4	0	2	0	6	2	2	25	3	0	30	1	18	6	1	0 2	25 0	170
8:15AM	0	107	10	0	117	1	0	2	3	0	5	0	2	29	7	0	38	0	12	1	2	0 1	. 5 3	175
8:30AM	2	97	9	0	108	1	1	1	3	0	5	2	2	58	2	0	62	1	10	4	5	0 1	9 0	194
8:45AM	5	87	4	0	96	0	2	4	2	0	8	0	2	49	6	0	57	0	4	1	1	0	6 0	167
Hourly Total	7	396	27	0	430	3	7	7	10	0	24	4	8	161	18	0	187	2	44	12	9	0 6	i5 3	706
9:00AM	1	76	5	0	82	1	1	0	0	0	1	0	0	37	9	0	46	0	7	2	1	0 1	.0 0	139
9:15AM	0	44	2	0	46	1	2	2	0	0	4	0	5	38	5	0	48	1	4	1	1	0	6 0	104
9:30AM	0	0	0	0	0	0	0	0	0	0	0	0	0	0	0	0	0	0	0	0	0	0	0 0	C
Hourly Total	1	120	7	0	128	2	3	2	0	0	5	0	5	75	14	0	94	1	11	3	2	0 1	.6 0	243
2:00PM	2	39	1	0	42	1	0	2	3	0	5	0	4	43	5	0	52	0	3	1	0	0	4 0	103
2:15PM	0	41	4	0	45	2	0	4	2	0	6	0	3	44	1	0	48	0	6	2	2	0 1	.0 0	109
2:30PM	1	34	0	0	35	0	1	2	0	0	3	0	2	49	8	0	59	1	3	0	1	0	4 0	101
2:45PM	1	45	0	0	46	0	1	0	2	0	3	0	4	50	12	0	66	0	9	2	1	0 1	2 0	127
Hourly Total	4	159	5	0	168	3	2	8	7	0	17	0	13	186	26	0	225	1	21	5	4	0 3	0	440
3:00PM	1	48	2	0	51	1	1	2	1	0	4	1	3	71	13	0	87	0	7	1	0	0	8 0	150
3:15PM	4	47	0	0	51	1	0	3	0	0	3	1	2	61	13	0	76	0	9	0	1	0 1	.0 0	140
3:30PM	2	43	1	0	46	2	3	1	6	0	10	0	2	66	9	0	77	0	6	3	1	0 1	.0 0	143
3:45PM	1	50	3	0	54	2	0	4	3	0	7	0	4	64	10	0	78	0	3	0	2	0	5 0	144
Hourly Total	8	188	6	0	202	6	4	10	10	0	24	2	11	262	45	0	318	0	25	4		0 3	3 0	577
4:00PM	3	47	0	0	50	2	0	1	5	0	6	0	3	68	11	0	82	0	12	1	1	0 1	.4 0	152
4:15PM	1	42	2	0	45	0	5	1	5	0	11	2	4	63	5	0	72	0	6	5	0	0 1	1 0	139
4:30PM	2	49	0	0	51	0	1	4	9	0	14	0	4	79	12	0	95	0	9	0	0	0	9 0	169
4:45PM	5	47	1	0	53	0	2	6	1	0	9	0	5	71	13	0	89	0	11	1	2	0 1	4 0	165
Hourly Total	11	185	3	0	199	2	8	12	20	0	40	2	16	281	41	0	338	0	38	7	3	0 4	18 0	625
5:00PM	2	53	2	0	57	1	0	2	1	0	3	1	3	83	9	0	95	0	6	0	1	0	7 0	162
5:15PM	2	52	0	0	54	1	1	3	5	0	9	0	4	73	10	0	87	0	6	2	2	0 1	.0 0	160
5:30PM	1	42	0	0	43	2	3	3	7	0	13	0	5	56	8	0	69	0	7	5	1	0 1	.3 0	138
5:45PM	2	33	1	0	36	0	0	2	3	0	5	0	7	64	6	0	77	0	7	1	6	0 1	4 0	132
Hourly Total	7	180	3	0	190	4	4	10	16	0	30	1	19	276	33	0	328	0	26	8	10	0 4	4 0	592
Total	40	1406	60	0	1506	20	31	51	66	0	148	9	75	1292	183	0	1550	5	182	44	35	0 26	i1 3	3465
% Approach		93.4%	4.0% (_	_			44.6% 0	%	-	_			11.8% (-	_		6.9%	13.4% 09		_	<u> </u>
% Total		40.6%			3.5%			1.5%	1.9% 0		4.3%			37.3%	5.3% (14.7%		5.3%	1.3%	1.0% 09	6 7.5	% -	
Motorcycles	0	1	0	0	1		0	0		0	0	_	1	5	1	0	7		2	0		0	3 -	11
% Motorcycles	0%	0.1%	0% (0%	0.1%	_	0%	0%	0% 0	%	0%	_	1.3%	0.4%	0.5% ()%	0.5%	_	1.1%	0%	2.9% 09	6 1.1		0.3%
Lights	38		56		1467		29	44		0	137		73	1260	170	0	1503		170	36		0 23		3345
% Lights									97.0% 0	% 9		_	_		92.9% (91.4% 09			96.5%
Single-Unit Trucks	1	9	1	0	11		1	1		0	4	_	0	7	3	0	10		2	1		0	5 -	30
% Single-Unit Trucks	2.5%				0.7%	_			3.0% 0			_	0%	0.5%	1.6% (_		2.3%	5.7% 09			0.9%
Articulated Trucks	0	0		0	0		0	0	0		0		0	0	0		0		0	0	0		0 -	(
% Articulated Trucks	0%	0%	0% (0%	-	0%	0%	0% 0		0%	-	0%	0%	0% (0%	-	0%	0%	0% 09		% -	0%
Buses	0	18		0	18	-	0	0	0		0	-	0	17	8		25	-	4	0	0		4 -	47
% Buses	0%		0% (1.2%	-	0%	0%	0% 0		0%	-	0%	1.3%	4.4% (-	2.2%	0%	0% 09			1.4%
Bicycles on Road	1	5	3		9	-	1	6	0		7	-	1	3	1		5	-	4	7	0		1 -	32
% Bicycles on Road	_		5.0% (-	3.2%		0% 0			-			0.5% (-	2.2% 1		0% 09			0.9%
Pedestrians	-	-	-	-	-	18	-	-	-		-	9	-	-	-	-	-	5	-	-	-		- 3	_
% Pedestrians	-	_	_	-	- 9	90.0%	-	_		-	_	100%	-	_	_	-	_	100%	-	_		-	- 100%	
Bicycles on Crosswalk	-			_		2	-		_			0	-			_	_	0	-	_			- 0	_
% Bicycles on Crosswalk	-	-		_		10.0%	-			-	_		-	-	_	-	-	0%	-	_		-	- 0%	_
	1					,0	l .					5,0						5,5					0 / 0	1

^{*}Pedestrians and Bicycles on Crosswalk. L: Left, R: Right, T: Thru, U: U-Turn

Tue Oct 25, 2022

Full Length (7:30 AM-9:30 AM, 2 PM-6 PM) All Classes (Motorcycles, Lights, Single-Unit Trucks, Articulated Trucks, Buses, Pedestrians, Bicycles on Road, Bicycles on Crosswalk) All Movements

ID: 1012895, Location: 48.480335, -123.339749,

Site Code: TIN000532

[W] Cedarglen Rd

Total: 535 261 Out: 274

In: 261

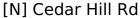
35 44 182

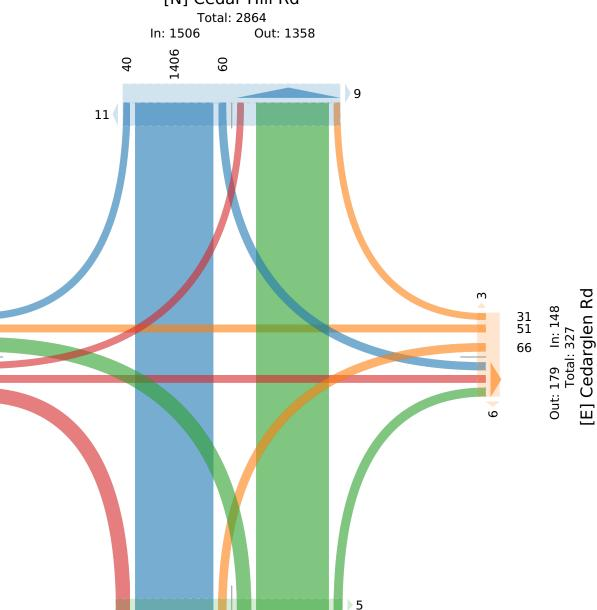
~



McElhanney

Provided by: McElhanney Kamloops 710 Laval Crescent, Kamloops, BC, V2C5P3, CA





Out: 1654

In: 1550

1292

75

Total: 3204

[S] Cedar Hill Rd

Tue Oct 25, 2022

AM Peak (8 AM - 9 AM) - Overall Peak Hour
All Classes (Motorcycles, Lights, Single-Unit Trucks,
Articulated Trucks, Buses, Pedestrians, Bicycles on Road,
Bicycles on Crosswalk)

All Movements

ID: 1012895, Location: 48.480335, -123.339749, Site Code:

TIN000532



McElhanney

Provided by: McElhanney Kamloops 710 Laval Crescent, Kamloops, BC, V2C5P3, CA

Leg		Hill Ro	l				Cedarg							Hill Rd	l.				Cedarg						
Direction	Southl						Westbo						Northb						Eastbo						
Time	R	T	L	U	App	Ped*	R	T	L	U	App	Ped*	R	T	L		App	Ped*		T		U		Ped*	
2022-10-25 8:00AM	0	105	4	0	109	1	4	0	2	0	6	2	2	25	3	0	30	1	18	6	1	0	25	0	170
8:15AM	0	107	10	0	117	1	0	2	3	0	5	0	2	29	7	0	38	0	12	1	2	0	15	3	175
8:30AM	2	97	9	0	108	1	1	1	3	0	5	2	2	58	2	0	62	1	10	4	5	0	19	0	194
8:45AM	5	87	4	0	96	0	2	4	2	0	8	0	2	49	6	0	57	0	4	1	1	0	6	0	167
Total	7	396	27	0	430	3	7	7	10	0	24	4	8	161	18	0	187	2	44	12	9	0	65	3	70
% Approach	1.6%	92.1%	6.3%	0%	-	-	29.2%	29.2%	41.7% 0	%	-	-	4.3%	86.1%	9.6% ()%	-	-	67.7%	18.5%	13.8%	0%	-	-	
% Total	1.0%	56.1%	3.8%	0%	60.9%	-	1.0%	1.0%	1.4% 0	%	3.4%	-	1.1%	22.8%	2.5% ()% 2	26.5%	-	6.2%	1.7%	1.3%	0%	9.2%	-	
PHF	0.350	0.927	0.650	-	0.918	-	0.500	0.333	0.833	-	0.714	-	1.000	0.690	0.643	-	0.750	-	0.597	0.417	0.450	-	0.620	-	0.899
Motorcycles	0	0	0	0	0	-	0	0	0	0	0	-	0	0	0	0	0	-	1	0	1	0	2	-	:
% Motorcycles	0%	0%	0%	0%	0%	-	0%	0%	0% 0	%	0%	-	0%	0%	0% ()%	0%	-	2.3%	0%	11.1%	0%	3.1%	-	0.3%
Lights	7	386	26	0	419	-	6	4	9	0	19	-	8	155	16	0	179	-	41	9	8	0	58	-	67
% Lights	100%	97.5%	96.3%	0% 9	97.4%	-	85.7%	57.1%	90.0% 0	% 7	79.2%	-	100%	96.3%	88.9% ()% 9	5.7%	-	93.2%	75.0%	88.9%	0% 8	89.2%	-	95.6%
Single-Unit Trucks	0	3	0	0	3	-	0	0	1	0	1	-	0	2	0	0	2	-	0	1	0	0	1	-	
% Single-Unit Trucks	0%	0.8%	0%	0%	0.7%	-	0%	0%	10.0% 0	%	4.2%	-	0%	1.2%	0% ()%	1.1%	-	0%	8.3%	0%	0%	1.5%	-	1.0%
Articulated Trucks	0	0	0	0	0	-	0	0	0	0	0	-	0	0	0	0	0	-	0	0	0	0	0	-	(
% Articulated Trucks	0%	0%	0%	0%	0%	-	0%	0%	0% 0	%	0%	-	0%	0%	0% ()%	0%	-	0%	0%	0%	0%	0%	-	0%
Buses	0	4	0	0	4	-	0	0	0	0	0	-	0	3	2	0	5	-	1	0	0	0	1	-	10
% Buses	0%	1.0%	0%	0%	0.9%	-	0%	0%	0% 0	%	0%	-	0%	1.9%	11.1% ()%	2.7%	-	2.3%	0%	0%	0%	1.5%	-	1.4%
Bicycles on Road	0	3	1	0	4	-	1	3	0	0	4	-	0	1	0	0	1	-	1	2	0	0	3	-	12
% Bicycles on Road	0%	0.8%	3.7%	0%	0.9%	-	14.3%	42.9%	0% 0	% 1	16.7%	-	0%	0.6%	0% ()%	0.5%	-	2.3%	16.7%	0%	0%	4.6%	-	1.7%
Pedestrians	-	-	-	-	-	1	-	-	-	-	-	4	-	-	-	-	-	2	-	-	-	-	-	3	
% Pedestrians	-	-	-	-	-	33.3%	-	-	-	-	- 1	100%	-	-	-	-	-	100%	-	-	-	-	- 1	100%	
Bicycles on Crosswalk	-	-	-	-	-	2	-	-	-	-	-	0	-	-	-	-	-	0	-	-	-	-	-	0	
% Bicycles on Crosswalk	-	-	-	-	-	66.7%	-	-	-	-	-	0%	-	-	-	-	-	0%	-	-	-	-	-	0%	

^{*}Pedestrians and Bicycles on Crosswalk. L: Left, R: Right, T: Thru, U: U-Turn

Tue Oct 25, 2022

AM Peak (8 AM - 9 AM) - Overall Peak Hour All Classes (Motorcycles, Lights, Single-Unit Trucks, Articulated Trucks, Buses, Pedestrians, Bicycles on Road, Bicycles on Crosswalk) All Movements

ID: 1012895, Location: 48.480335, -123.339749, Site Code: TIN000532

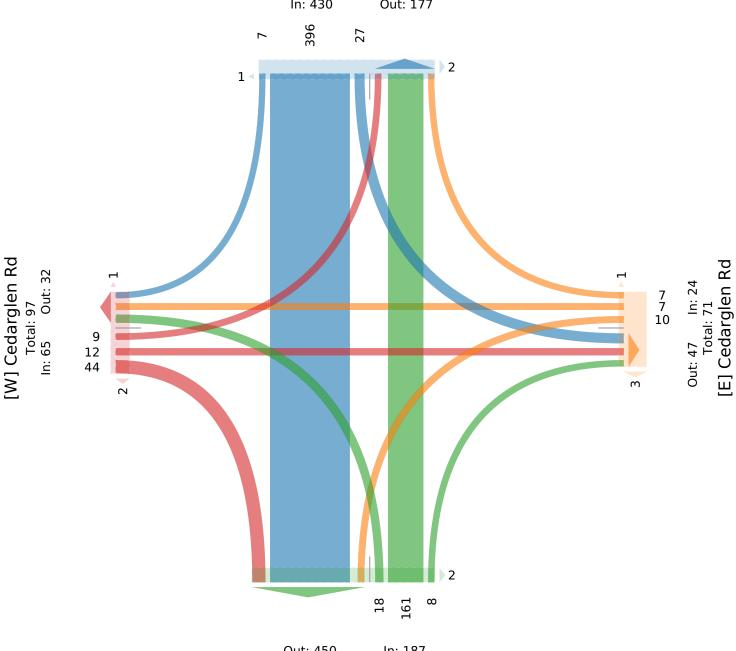


McElhanney

Provided by: McElhanney Kamloops 710 Laval Crescent, Kamloops, BC, V2C5P3, CA



Total: 607 In: 430 Out: 177



Out: 450 In: 187
Total: 637
[S] Cedar Hill Rd

Tue Oct 25, 2022 PM Peak (4:30 PM - 5:30 PM) All Classes (Motorcycles, Lights, Single-Unit Trucks, Articulated Trucks, Buses, Pedestrians, Bicycles on Road, Bicycles on Crosswalk)

All Movements

ID: 1012895, Location: 48.480335, -123.339749, Site Code: TIN000532



McElhanney

Provided by: McElhanney Kamloops 710 Laval Crescent, Kamloops, BC, V2C5P3, CA

Leg	Cedar	Hill Rd					Cedarg	len Rd					Cedar I	Hill Rd					Cedarg	glen Rd				П	
Direction	Southb	ound					Westbo	und					Northb	ound					Eastbo	und					
Time	R	T	L	U	App	Ped*	R	T	L	U	App	Ped*	R	T	L	U	App I	Ped*	R	T	L	U	App Pe	*d*	Int
2022-10-25 4:30PM	2	49	0	0	51	0	1	4	9	0	14	0	4	79	12	0	95	0	9	0	0	0	9	0	169
4:45PM	5	47	1	0	53	0	2	6	1	0	9	0	5	71	13	0	89	0	11	1	2	0	14	0	165
5:00PM	2	53	2	0	57	1	0	2	1	0	3	1	3	83	9	0	95	0	6	0	1	0	7	0	162
5:15PM	2	52	0	0	54	1	1	3	5	0	9	0	4	73	10	0	87	0	6	2	2	0	10	0	160
Total	11	201	3	0	215	2	4	15	16	0	35	1	16	306	44	0	366	0	32	3	5	0	40	0	656
% Approach	5.1%	93.5%	1.4%	0%	-	-	11.4%	42.9%	45.7% 0	%	-	-	4.4%	83.6%	12.0% ()%	-	-	80.0%	7.5%	12.5% ()%	-	-	-
% Total	1.7%	30.6%	0.5%	0% 3	32.8%	-	0.6%	2.3%	2.4% 0	%	5.3%	-	2.4%	46.6%	6.7% ()% 5	55.8%	-	4.9%	0.5%	0.8%)%	6.1%	-	-
PHF	0.550	0.943	0.375	-	0.939	-	0.500	0.583	0.444	-	0.654	-	0.800	0.922	0.846	-	0.963	-	0.705	0.375	0.625	-	0.696	-	0.978
Motorcycles	0	0	0	0	0	-	0	0	0	0	0	-	1	3	1	0	5	-	0	0	0	0	0	-	5
% Motorcycles	0%	0%	0%	0%	0%	-	0%	0%	0% 0	%	0%	-	6.3%	1.0%	2.3% ()%	1.4%	-	0%	0%	0% ()%	0%	-	0.8%
Lights	11	197	3	0	211	-	4	14	16	0	34	-	15	299	42	0	356	-	31	3	5	0	39	-	640
% Lights	100%	98.0%	100%	0% 9	98.1%	-	100%	93.3%	100% 0	% 9	97.1%	-	93.8%	97.7%	95.5% ()% 9	97.3%	-	96.9%	100%	100% ()% 9	97.5%	-	97.6%
Single-Unit Trucks	0	0	0	0	0	-	0	0	0	0	0	-	0	1	1	0	2	-	0	0	0	0	0	-	2
% Single-Unit Trucks	0%	0%	0%	0%	0%	-	0%	0%	0% 0	1%	0%	-	0%	0.3%	2.3% ()%	0.5%	-	0%	0%	0% ()%	0%	-	0.3%
Articulated Trucks	0	0	0	0	0	-	0	0	0	0	0	-	0	0	0	0	0	-	0	0	0	0	0	-	0
% Articulated Trucks	0%	0%	0%	0%	0%	-	0%	0%	0% 0	1%	0%	-	0%	0%	0% ()%	0%	-	0%	0%	0% ()%	0%	-	0%
Buses	0	3	0	0	3	-	0	0	0	0	0	-	0	3	0	0	3	-	0	0	0	0	0	-	6
% Buses	0%	1.5%	0%	0%	1.4%	-	0%	0%	0% 0	1%	0%	-	0%	1.0%	0% ()%	0.8%	-	0%	0%	0% ()%	0%	-	0.9%
Bicycles on Road	0	1	0	0	1	-	0	1	0	0	1	-	0	0	0	0	0	-	1	0	0	0	1	-	3
% Bicycles on Road	0%	0.5%	0%	0%	0.5%	-	0%	6.7%	0% 0	%	2.9%	-	0%	0%	0% ()%	0%	-	3.1%	0%	0% ()%	2.5%	-	0.5%
Pedestrians	-	-	-	-	-	2	-	-	-	-	-	1	-	-	-	-	-	0	-	-	-	-	-	0	
% Pedestrians	-	-	-	-	-	100%	-	-	-	-	- 3	100%	-	-	-	-	-	-	-	-	-	-	-	-	-
Bicycles on Crosswalk	-	-	-	-	-	0	-	-	-	-	-	0	-	-	-	-	-	0	-	-	-	-	-	0	
% Bicycles on Crosswalk	-	-	-	-	-	0%	-	-	-	-	-	0%	-	-	-	-	-	-	-	-	-	-	-	-	-

^{*}Pedestrians and Bicycles on Crosswalk. L: Left, R: Right, T: Thru, U: U-Turn

Tue Oct 25, 2022 PM Peak (4:30 PM - 5:30 PM) All Classes (Motorcycles, Lights, Single-Unit Trucks, Articulated Trucks, Buses, Pedestrians, Bicycles on Road, Bicycles on Crosswalk) All Movements

ID: 1012895, Location: 48.480335, -123.339749,

Site Code: TIN000532

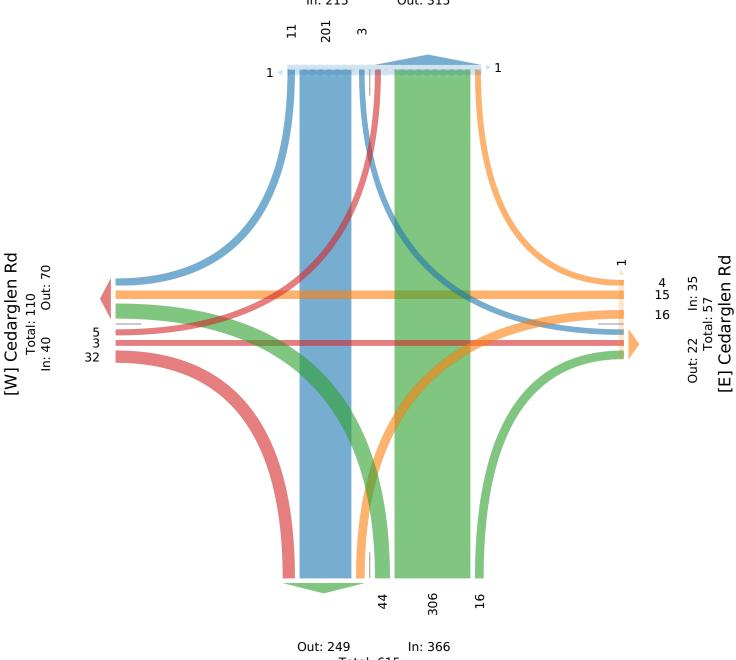


McElhanney

Provided by: McElhanney Kamloops 710 Laval Crescent, Kamloops, BC, V2C5P3, CA

[N] Cedar Hill Rd

Total: 530 In: 215 Out: 315



Out: 249 In: 366 Total: 615 [S] Cedar Hill Rd